Comparing Water Use in Semi-arid Montane Aspen, Conifer, Sage and Grass/Forb Ecosystem



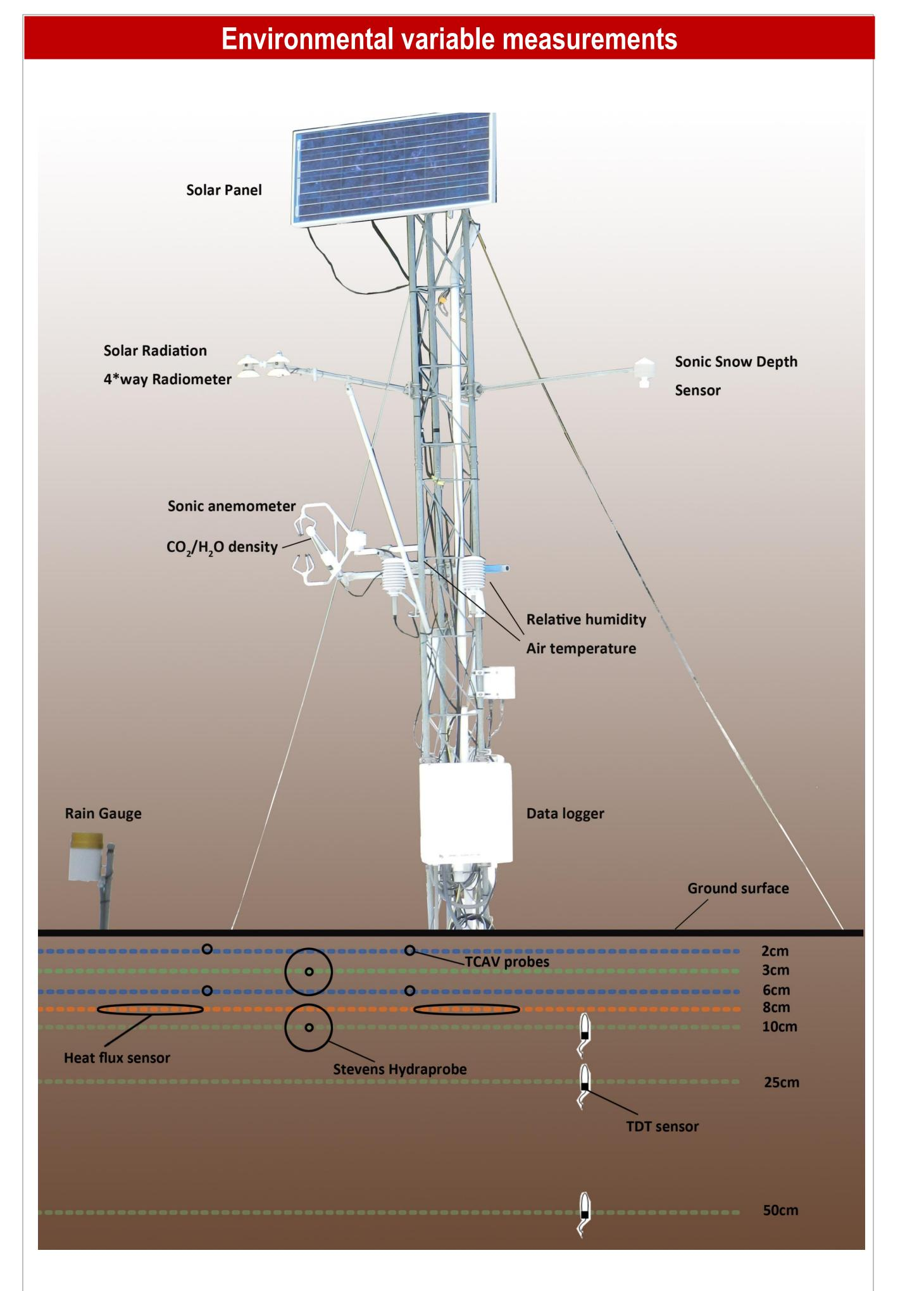
Ling Lu, Lawrence E. Hipps and Scott B. Jones¹

¹Utah State University, Department of Plants, Soils and Climate, Logan, Utah



Introduction

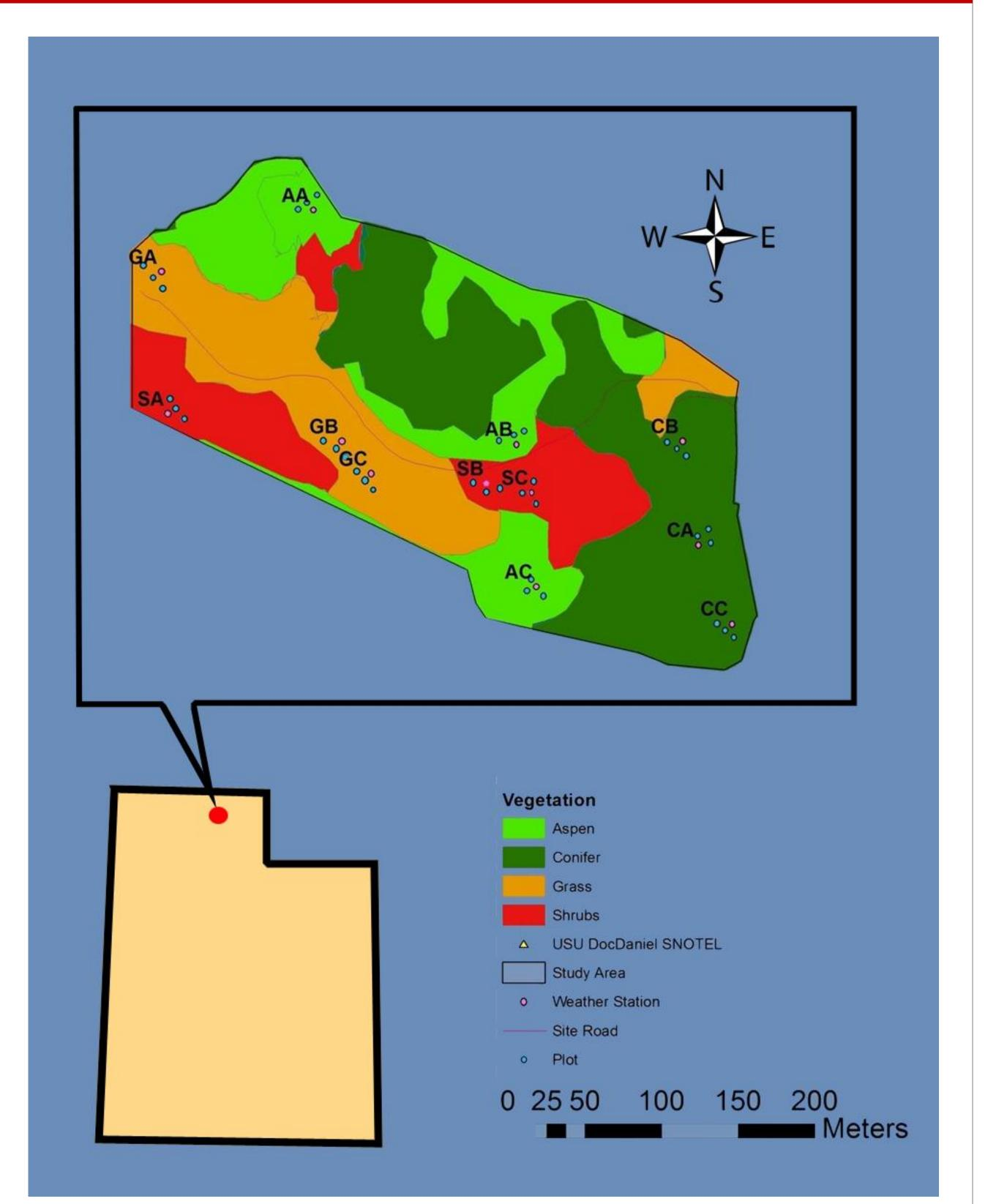
A portion of the T.W. Daniel Experimental Forest (TWDEF) has been instrumented for monitoring weather and environmental conditions. These data provide detailed climatic variables at 2600 m elevation. Soil water content measurements were used to model evaporation, transpiration and ET in four common semi-arid montane vegetation types (Aspen, Conifer, Grass/Forb and

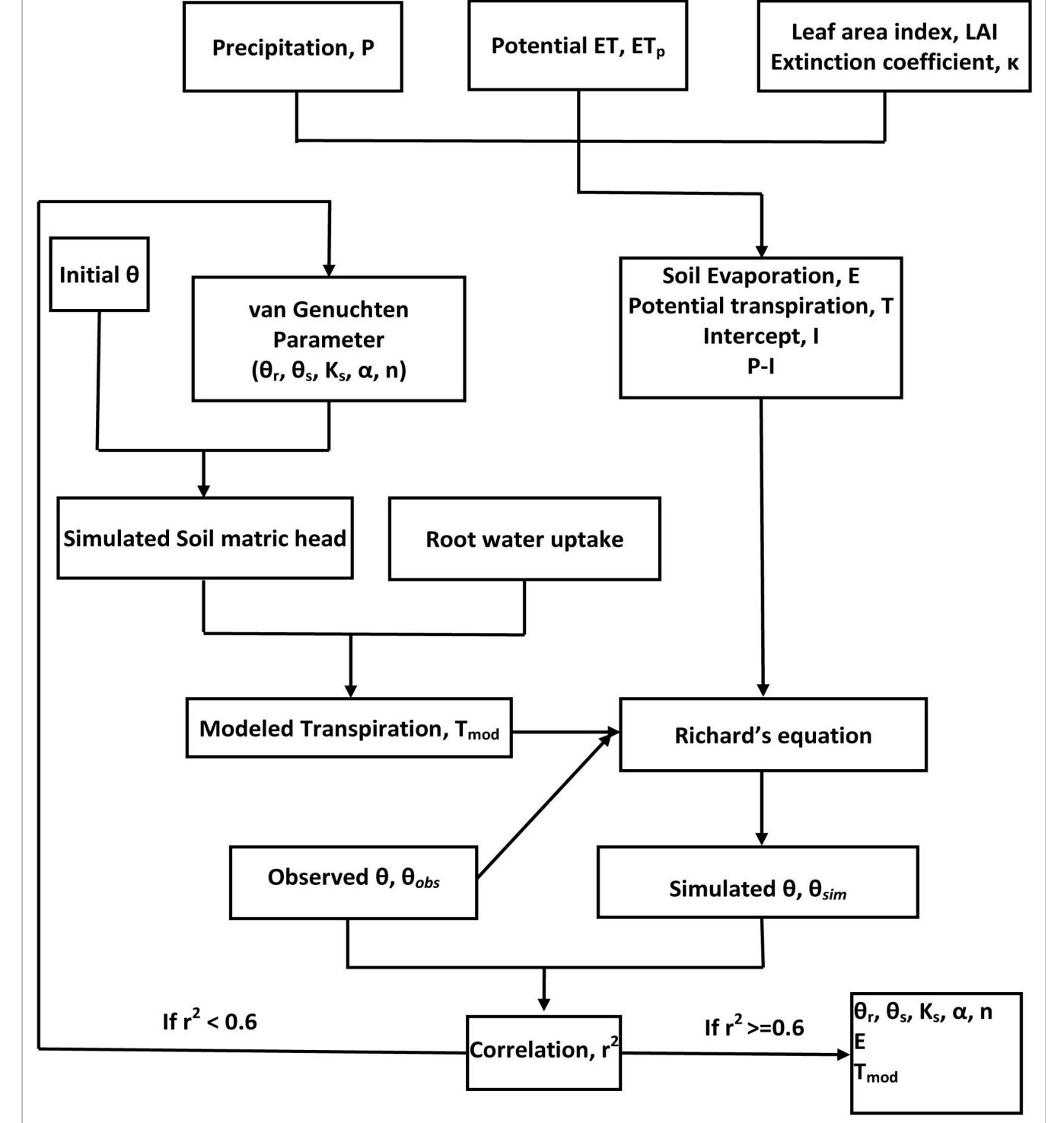


Solar radiation Air temperature Relative humidity Wind speed Albedo

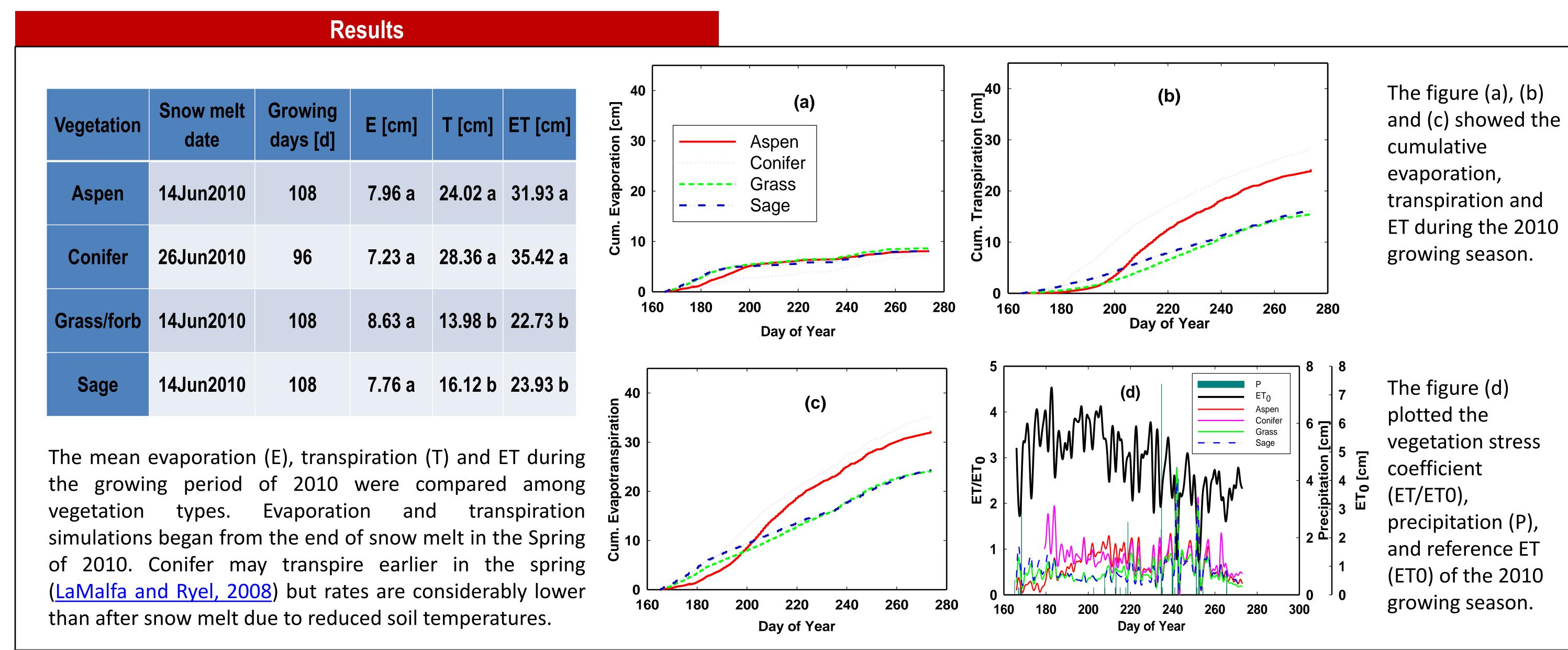
Sagebrush) during the 2010 growing season.

Study area





TWDEF experimental plot layout. TWDEF located at the Bear River Range of the Wasatch Cache National Forest in Northern Utah, USA (41.86° N, 111.50° W), with an area of 8 ha and an elevation more than 2600 m. Climate is typical of the montane semi-arid intermountain west with a midgrowing season mean temperature of 14.4 °C. The meteorological tower, soil heat flux and soil moisture measurements at the TWDEF. Three plots for each type of vegetation and 3 subplots (5m×5m) within each plot were established at TWDEF. The meteorological towers are installed in a plot of each vegetation type. Soil moisture is collected within each subplot. The data are collected with several types of data loggers (CR1000/CR10X data loggers, Campbell Scientific, Logan, UT). The illustration of the numerical model's (HYDRUS-1D) input, output and major processes. Parameters P, ET_p and I were time-dependent upper boundary conditions (BC). The bottom BC (at 2 m soil depth) was free drainage. Initial θ was from observation data. LAI pheonological stage. LAI of conifer is measured using a Line Quantum Meter (MQ-301, Apogee), other vegetation was modeled using a logistic growth function (Yu et al., 2010; Barr et al., 2004). The normalized root density distribution was interpreted from soil pedon surveys (Boettinger and Lawley, 2004). This study was arranged in a completely randomized design. The PROC MIX (Ver. 9.3, SAS Inc. Raleigh, NC, USA) was used to analyze the effect of vegetation and clay content on evaporation, transpiration and ET data.



Summary and Conclusions

The HYDRUS-1D model provides an advanced simulation approach for estimating ET referencing direct soil moisture measurements.
 Transpiration and ET revealed significant differences between trees and Grass/forb and sage ecosystems.

 Vegetation showed correlations with clay content where conifer and grass occurred in limited clay content range.

Evaporation rates showed no significant difference

References and Acknowledgement

•Barr AG, Black TA, Hogg EH, Kljun N, Morgenstern K, Nesic Z. Inter-annual variability in the leaf area index of a boreal aspen-hazelnut forest in relation to net ecosystem production. Agricultural and Forest Meteorology (2004) 126:237-255.

Boettinger JL, Lawley J. TWDEF soils description (2004) <u>http://twdef.usu.edu/view.html</u>.
LaMalfa E, Ryel R. Differential Snowpack Accumulation and Water Dynamics in Aspen and Conifer Communities: Implications for Water Yield and Ecosystem Function. Ecosystems (2008) 11:569-581.
Simunek J, Sejna M, Saito H, Sakai M, van Genuchten MT. The HYDRUS-1D software package for simulating the one-dimensional movement of water, heat, and multiple solutes in Variably-saturated Media (2008): Department of environmental sciences university of California riverside, California.
Yu, Z., H. Lü, et al. (2010). "Long-term effects of re-vegetation on soil hydrological processes in vegetation-stabilized desert ecosystems." Hydrological Processes 24(1): 87-95.

The authors gratefully acknowledge support from the USDA Cooperative State Research, Education, and Extension Service supported by a Special Research Grant # 2008-34552-19042. We gratefully acknowledge assistance from Jonathan Carlisle.

Poster presented at the Spring Runoff Conference, Utah State University, Logan, UT, April 3-4, 2012